**CONTRACT:** Riverside **DATE FROM:** 01-Feb-2013

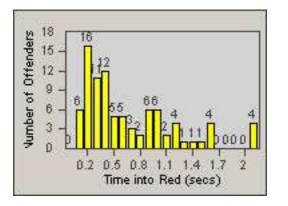
LOCATION: DATE TO:

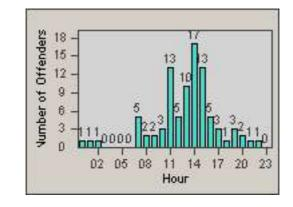
28-Feb-2013

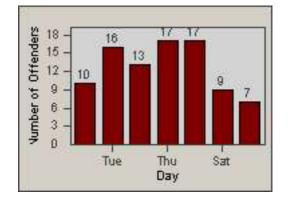


LANE 1

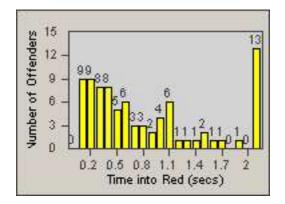
**RIV-ARVB-01** Arlington Ave

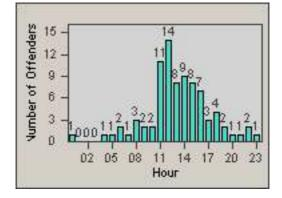


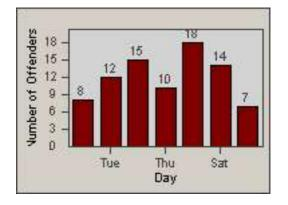




LANE 2









11

17 20

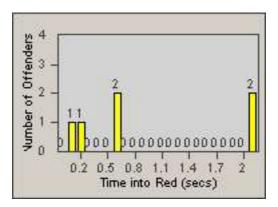
000

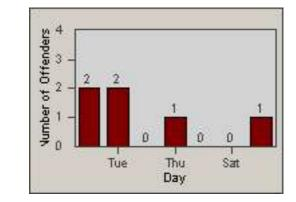
23

00000000

11 14

Hour





Vumber of Offenders

Þ0

00

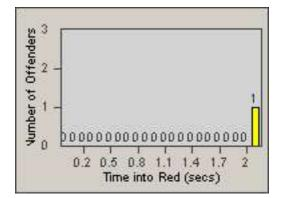
02 05

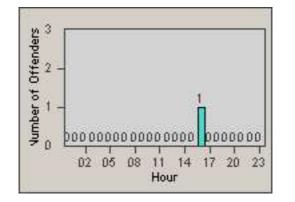
08

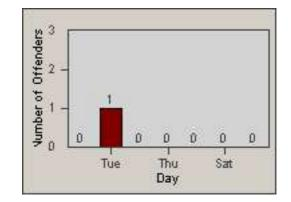
CONTRACT:	Riverside	LOCATION:	RIV-ARVB-01 Arlington Ave
DATE FROM:	01-Feb-2013	DATE TO:	28-Feb-2013

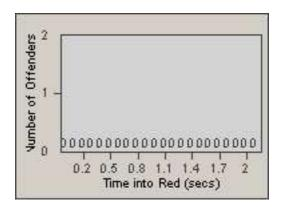


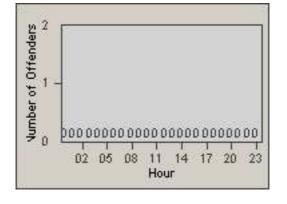
LANE 4

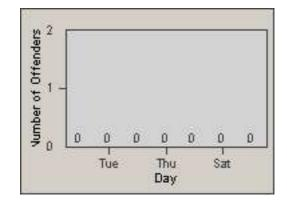




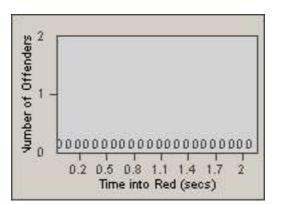


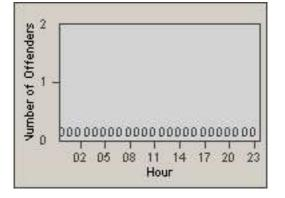


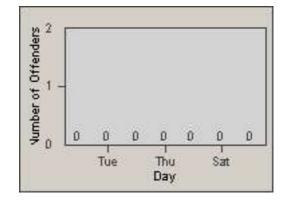






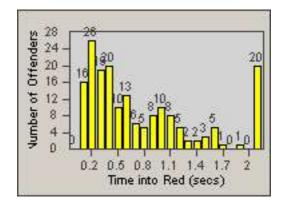


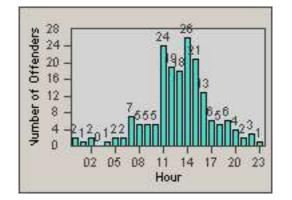


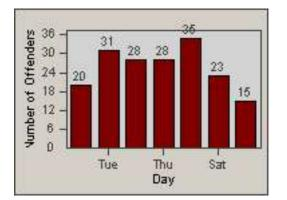


CONTRACT:	Riverside	LOCATION:	RIV-ARVB-01 Arlington Ave
DATE FROM:	01-Feb-2013	DATE TO:	28-Feb-2013









#### LANE TOTAL

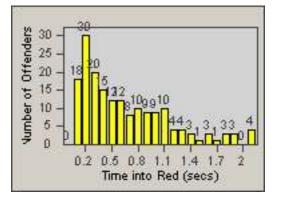
CONTRACT: Riverside DATE FROM: 01-Feb-2013

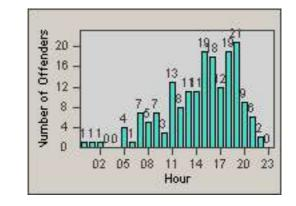
LOCATION: DATE TO:

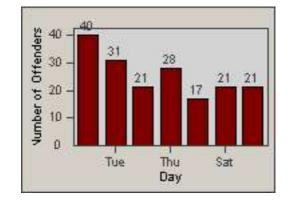
28-Feb-2013

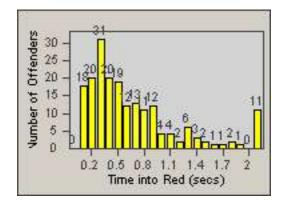
LANE 1

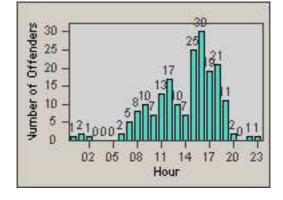
RIV-14MU-01 Mulberry St and Fourteenth St

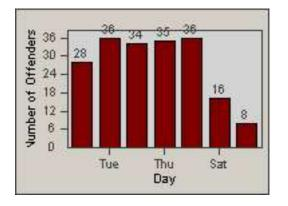




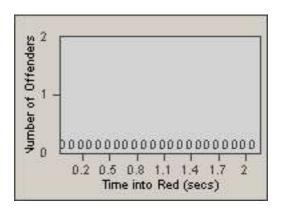


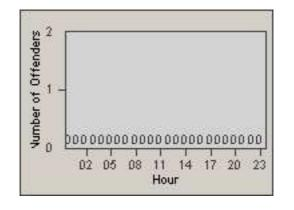


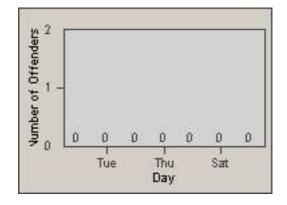




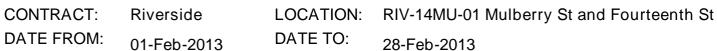






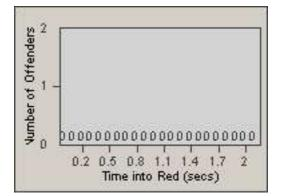


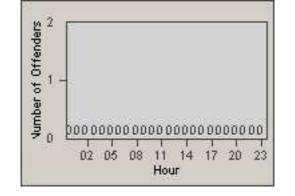


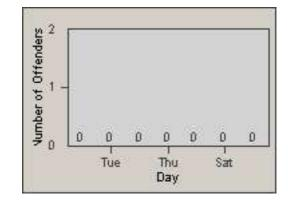




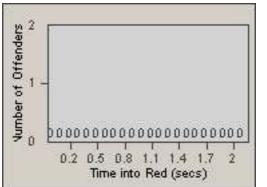
LANE 4





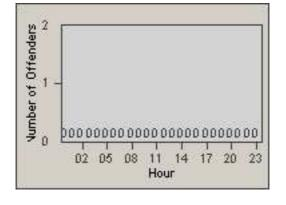


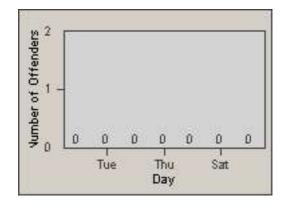
LANE 5



Time into Red (secs)

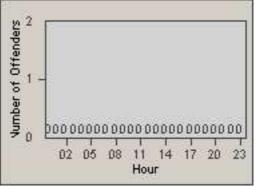
0.2 0.5 0.8 1.1 1.4 1.7



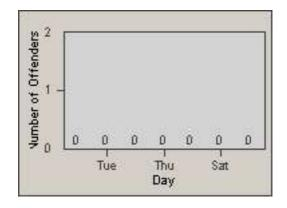




2



LANE 6

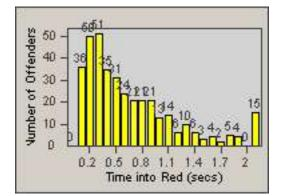


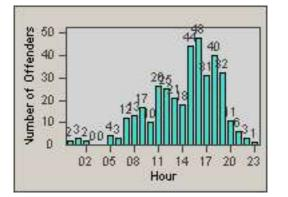
Number of Offenders  $\infty$ 

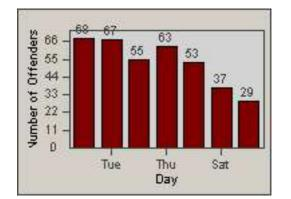
Number of Offenders

CONTRACT:	Riverside	LOCATION:	RIV-14MU-01 Mulberry St and Fourteenth St
DATE FROM:	01-Feb-2013	DATE TO:	28-Feb-2013









#### LOCATION: RIV-TY91-01 SB Tyler St and SR91 WB Ramps

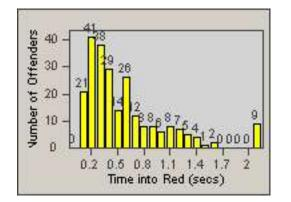
CONTRACT: DATE FROM:

01-Feb-2013 DATE TO:

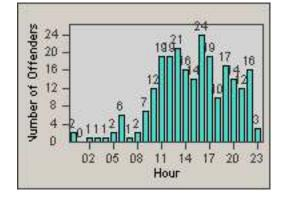
28-Feb-2013

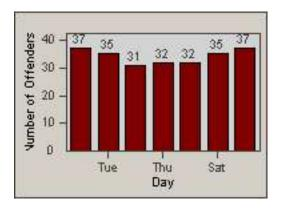


LANE 1

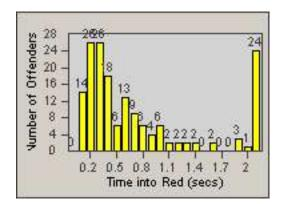


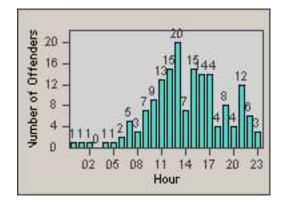
Riverside

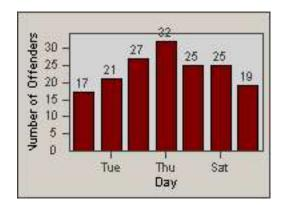










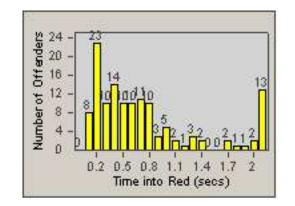


DATE TO:

LOCATION: RIV-TY91-01 SB Tyler St and SR91 WB Ramps

28-Feb-2013



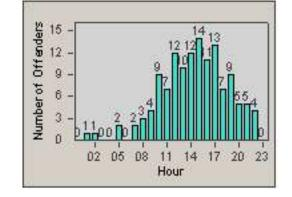


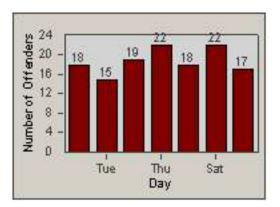
Riverside

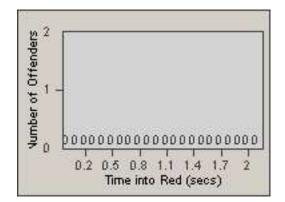
01-Feb-2013

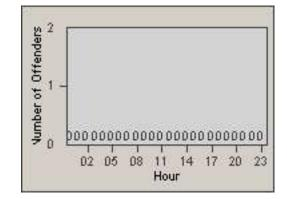
CONTRACT:

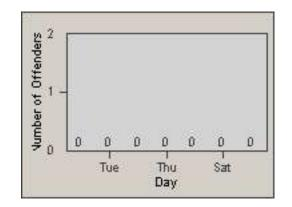
DATE FROM:











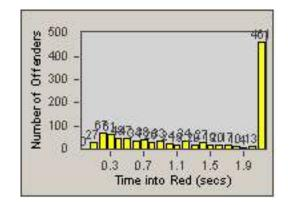


DATE TO:

LOCATION: RIV-TY91-01 SB Tyler St and SR91 WB Ramps

28-Feb-2013



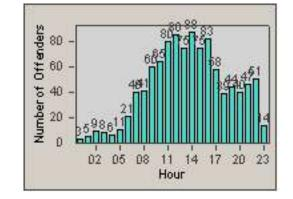


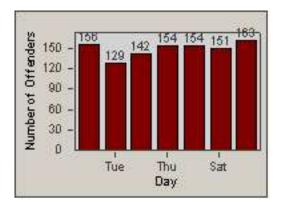
Riverside

01-Feb-2013

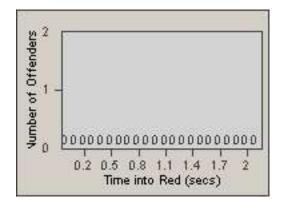
CONTRACT:

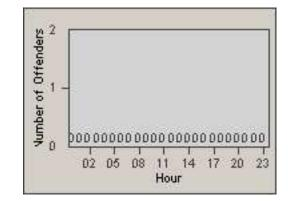
DATE FROM:

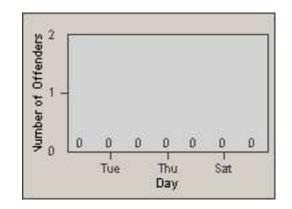




LANE 6







#### LANE TOTAL

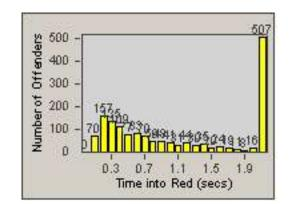
01-Feb-2013

DATE TO:

Riverside LOCATION: RIV-TY91-01 SB Tyler St and SR91 WB Ramps

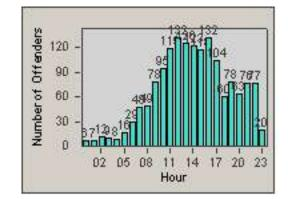
28-Feb-2013

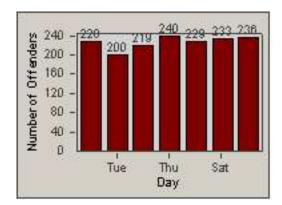




CONTRACT:

DATE FROM:





#### LOCATION: RIV-VBWO-01 Van Buren Blvd and Wood Rd

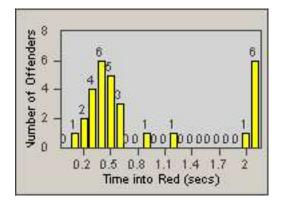
CONTRACT: DATE FROM:

01-Feb-2013 DATE TO:

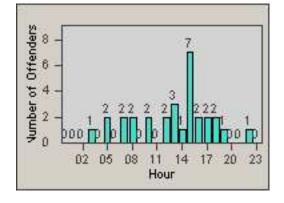
28-Feb-2013

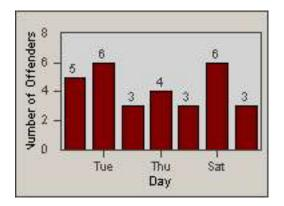


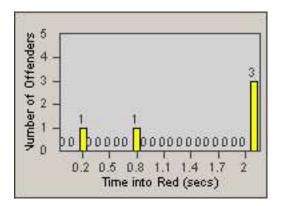
LANE 1

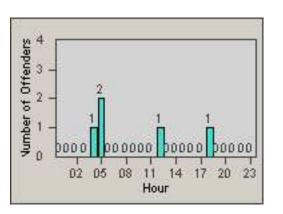


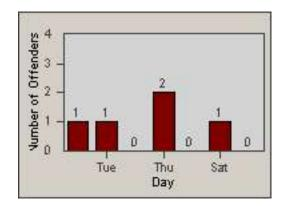
Riverside









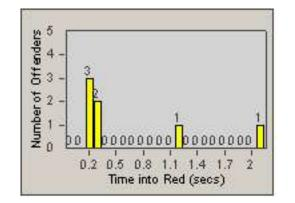


01-Feb-2013

Riverside LOCATION: RIV-VBWO-01 Van Buren Blvd and Wood Rd DATE TO:

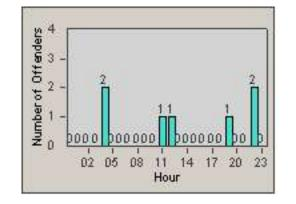
28-Feb-2013

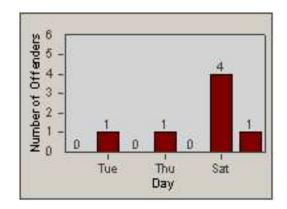




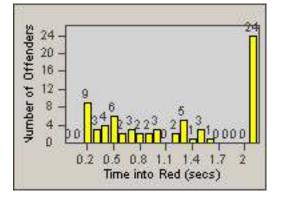
CONTRACT:

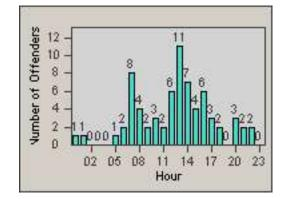
DATE FROM:

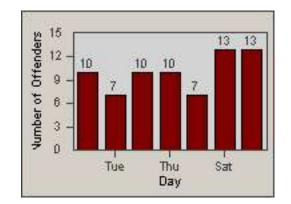












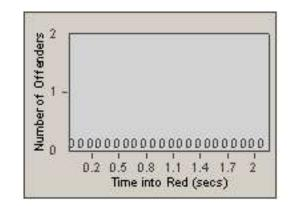


01-Feb-2013

Riverside LOCATION: RIV-VBWO-01 Van Buren Blvd and Wood Rd

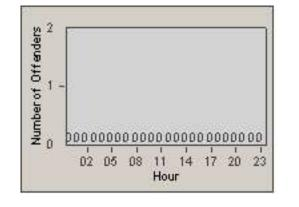
DATE TO: 28-Feb-2013

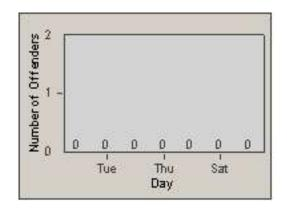




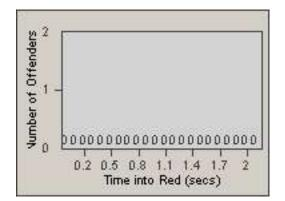
CONTRACT:

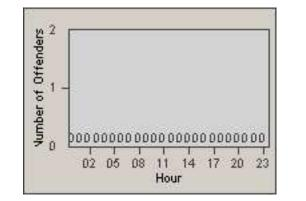
DATE FROM:

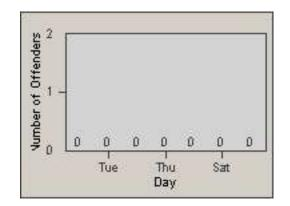




LANE 6







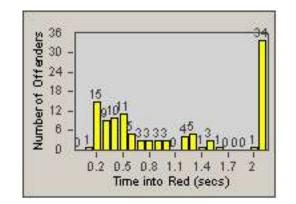
#### LANE TOTAL

DATE TO:

LOCATION: RIV-VBWO-01 Van Buren Blvd and Wood Rd

28-Feb-2013





Riverside

01-Feb-2013

CONTRACT:

DATE FROM:

